#### Fast-Track and Robust Reservoir Modeling Using Probabilistic Neural Network\*

Islam A. Mohamed<sup>1</sup> and Basem K. Abd El-Fattah<sup>1</sup>

Search and Discovery Article #42205 (2018)\*\* Posted May 14, 2018

\*Adapted from oral presentation given at the GEO 2018 13th Middle East Geosciences Conference and Exhibition, March 5-8, 2018, Manama, Bahrain \*\*Datapages © 2018. Serial rights given by author. For all other rights contact author directly.

<sup>1</sup>Rashpetco, Cairo, Egypt (<u>isoo\_27@hotmail.com</u>)

#### Abstract

In highly heterogeneous basins with complex subsurface geology, as the Nile Delta basin, the accurate prediction of reservoir characteristics is a must. The reservoir characterization is a continuous process that begins with the field discovery and ends with the last phases of production and abandonment. Reservoir static modeling is the final step in the reservoir characterization process and consists of building an upscaled geologic model to be an input to the fluid simulations. The geostatistical reservoir modeling (stochastic modeling) methods are widely used instead of the traditional deterministic modeling methods to consider the spatial statistics and uncertainties. However, the modeling workflows are slow, requiring months from initial model concept to flow simulation or other outputs; Moreover, the early stages errors become cumulative and are difficult to retrospectively change. The neural network inversion gained popularity over the last decades for its ability to establish nonlinear relationships between the petrophysical logs and seismic data. It has been used to predict various reservoir properties with a reasonable amount of accuracy. Its main limitation resides at seismic resolution, and to overcome this problem a resolution-enhancing workflow has been adopted. This case study is from a Pliocene turbidite field in the offshore Nile Delta to illustrate the proposed modeling workflow. As a beginning, the resolution enhancement of seismic data is accomplished using derivative attributes and structural smoothing. Then, after proper well-log data conditioning, the training and cross-validation of Probabilistic Neural Network (PNN) are performed to produce shale volume (Vsh), porosity ( $\phi$ ), and water saturation (Sw) 3D volumes. The permeability (k) is calculated from poro-perm relationship inside the reservoir. The results are then sampled in 3D grids and tested using dynamic simulation method to assimilate production history. After the initial history match process, PNN parameters are adjusted to improve the match. The final model represents the best match to original field measurements and production data, which is then used in drilling decisions and production planning. The proposed neural network workflow reduces the reservoir modeling construction time by 80-90%, mitigates the cumulative error problems, and decreases the statistical uncertainty as it depends purely on seismic data to distribute the reservoir properties.

#### **References Cited**

Cross, N.E., A. Cunningham, R.J. Cook, A. Taha, E. Esmaiel, and N. El Swidan, 2009, 3-D Seismic Geomorphology of a Deepwater Slope Channel System: The Sequoia Field, Offshore West Nile Delta, Egypt: Search and Discovery Article 20078, Web Accessed April 29, 2018,

http://www.searchanddiscovery.com/documents/2009/20078cross/ndx\_cross.pdf

Mohamed, I., O. Shenkar, and H. Mahmoud, 2017, Understanding reservoir heterogeneity through water saturation prediction via neural network - A case study from offshore Nile Delta: The Leading Edge, v. 36, p. 298-303, Web Accessed April 29, 2018, https://library.seg.org/doi/abs/10.1190/tle36040298.1

Mohamed, I., H. El-Mowafy, D. Kamel, and M. Heikal, 2014, Prestack seismic inversion versus neural-network analysis: A case study in the Scarab field offshore Nile Delta, Egypt: The Leading Edge, v. 33/5, p. 498–500, 502, 504, 506.

Samuel, A., B. Kneller, S. Raslan, A. Sharp, and C. Parsons, 2003, Prolithic deep-marine slope channels of the Nile Delta, Egypt: AAPG Bulletin, v. 87, p. 541–560.





CONFERENCE: 5 – 8 March 2018 6 – 8 March 2018

**BAHRAIN INTERNATIONAL EXHIBITION & CONVENTION CENTRE** 

### Fast-Track and Robust Reservoir Modeling Using Probabilistic Neural Network

Islam A. Mohamed and Basem K. Abd El-Fattah



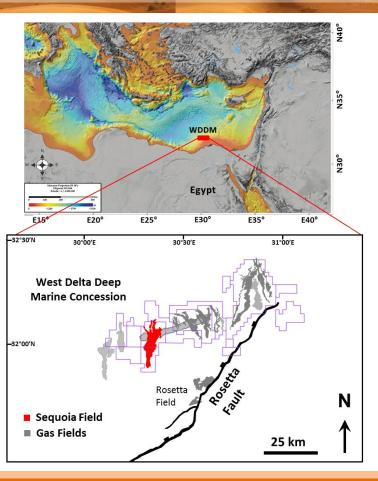
### Contents

- Introduction
- Methodology
  - Data Conditioning
  - Probabilistic Neural Network
  - Static Modeling
  - Dynamic Testing
- Conclusion

#### 13<sup>th</sup> Middle East Geosciences Conference and Exhibition

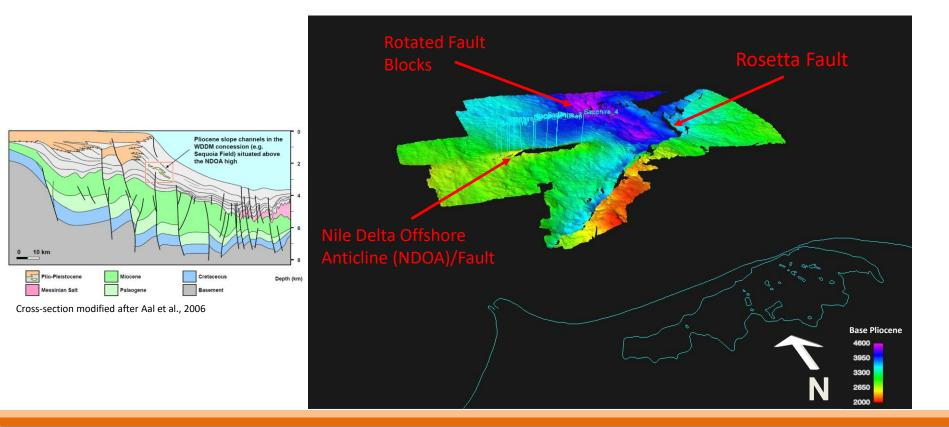
### Area of Study

- Location
  - Egypt, Offshore Nile Delta, West Delta Deep Marine
    (WDDM) concession
- Sequoia field
  - One of the biggest Pliocene gas fields

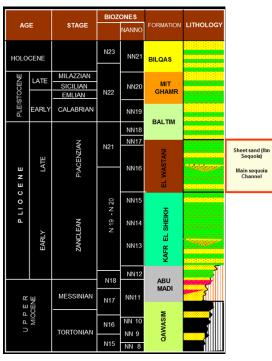




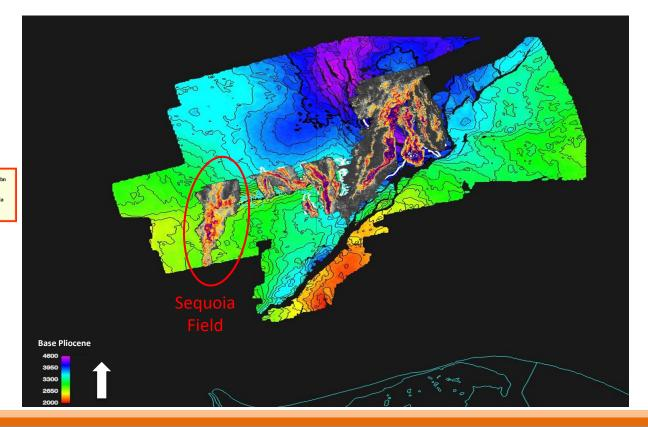
#### WDDM Major tectonic features



#### Pliocene reservoirs draped across tectonic elements



Nile Delta stratigraphic column

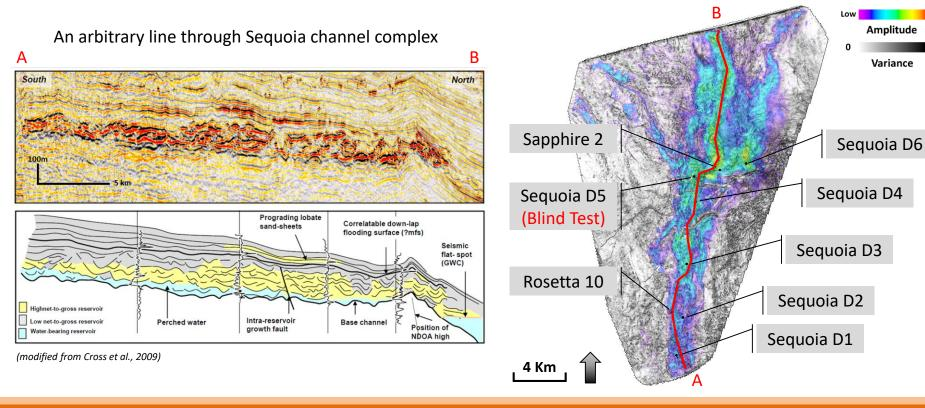


High

Amplitude

Variance

### Large-Scale Reservoir Architecture



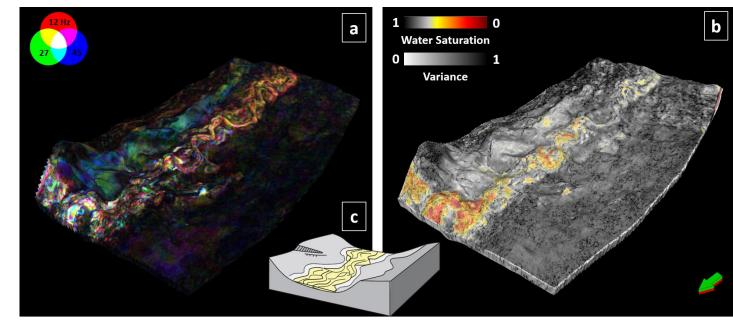
### Sequoia Channel Evolution Summary

Ibn Sequoia Sequioa channel abandoment and minor sheet sands

#### **Stage III** Narrower and straighter channels and splays

**Stage II** High sinuosity channel and associated splays

**Stage I** Braided, poorly confined channel deposition



#### 13<sup>th</sup> Middle East Geosciences Conference and Exhibition

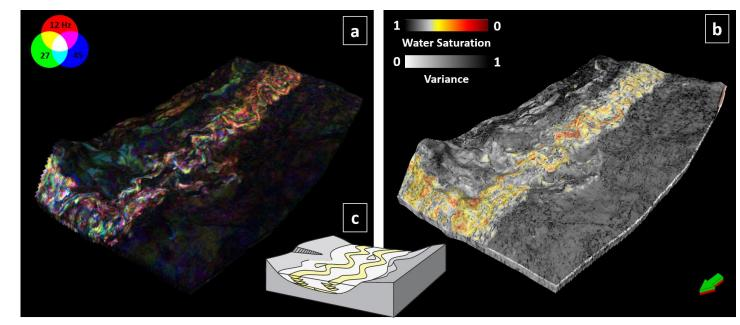
#### Ibn Sequoia

Sequioa channel abandoment and minor sheet sands

#### **Stage III** Narrower and straighter channels and splays

#### **Stage II** High sinuosity channel and associated splays

**Stage I** Braided, poorly confined channel deposition



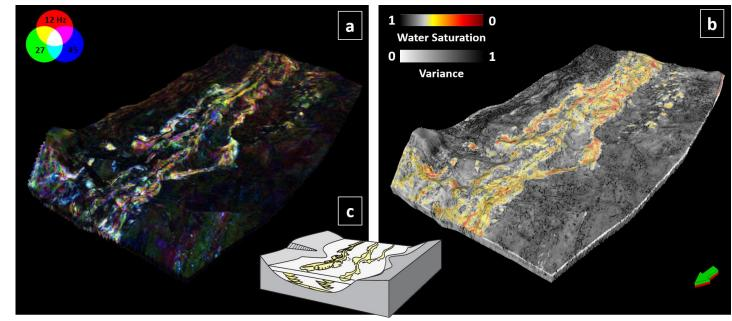
#### 13<sup>th</sup> Middle East Geosciences Conference and Exhibition

Ibn Sequoia Sequioa channel abandoment and minor sheet sands

#### **Stage III** Narrower and straighter channels and splays

**Stage II** High sinuosity channel and associated splays

**Stage I** Braided, poorly confined channel deposition




#### 13<sup>th</sup> Middle East Geosciences Conference and Exhibition

#### Ibn Sequoia Sequioa channel abandoment and minor sheet sands

#### **Stage III** Numerous small channals and splays

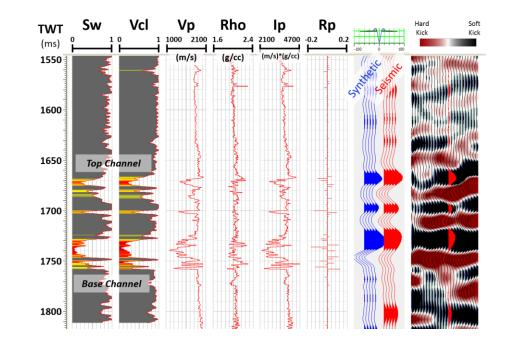
#### **Stage II** High sinuosity channel and associated splays

#### **Stage I** Braided, poorly confined channel deposition



### Sequoia Field – Reservoir Characteristics

- Multiple stacked channels that are up to 200 m in gross thickness, 77 m of pay
- An average effective porosity of 24%
- An average water saturation of 34%

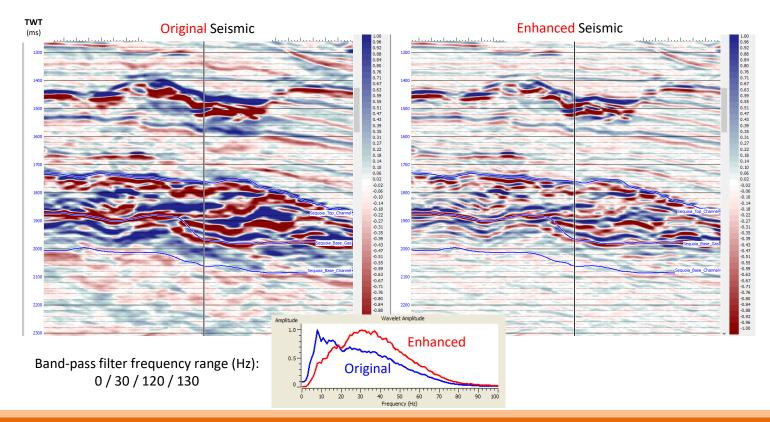


### Contents

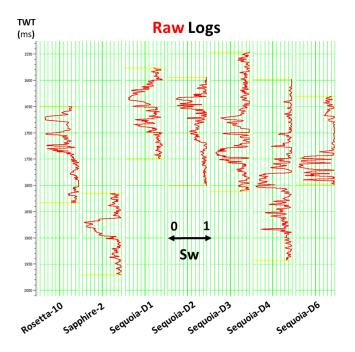
- Introduction
- Methodology
  - Data Conditioning
  - Probabilistic Neural Network
  - Static Modeling
  - Dynamic Testing
- Conclusion

13th Middle East Geosciences Conference and Exhibition

#### Seismic Resolution Enhancement – Band-Pass Filtering



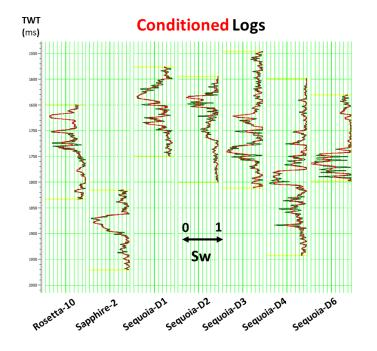
### Well Log Conditioning





#### Conditioning:

- Resampling
  - @ 4 ms
- Smoothing



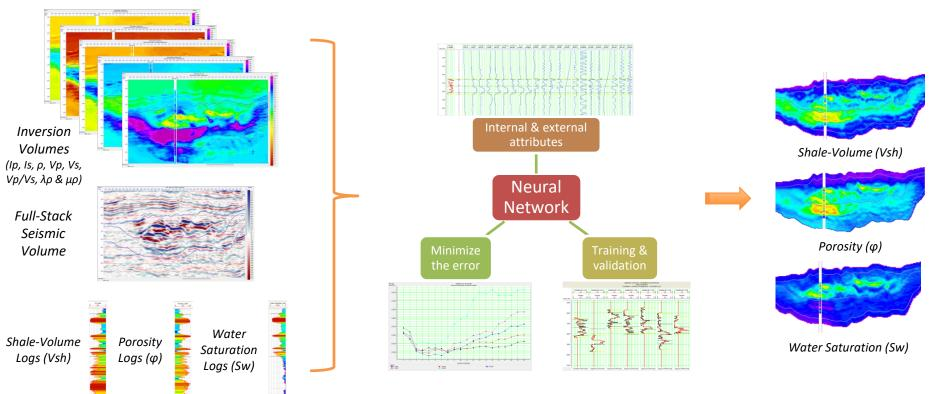
### Contents

Introduction

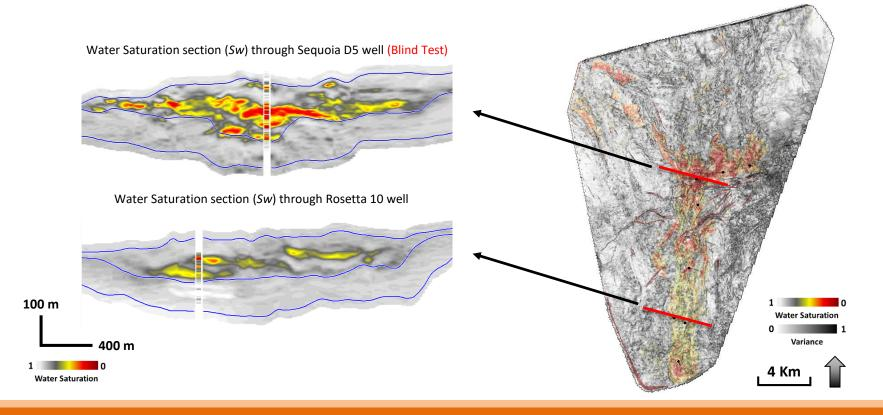
#### Methodology

- Data Conditioning
- Probabilistic Neural Network
- Static Modeling
- Dynamic Testing
- Conclusion

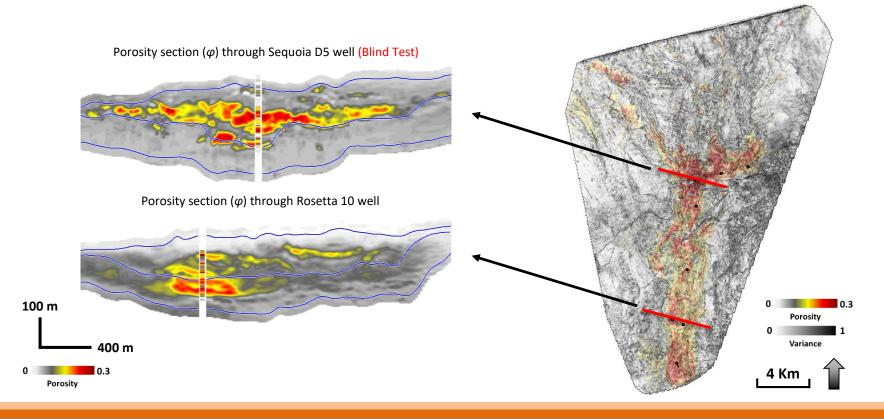
### **Probabilistic Neural Network**



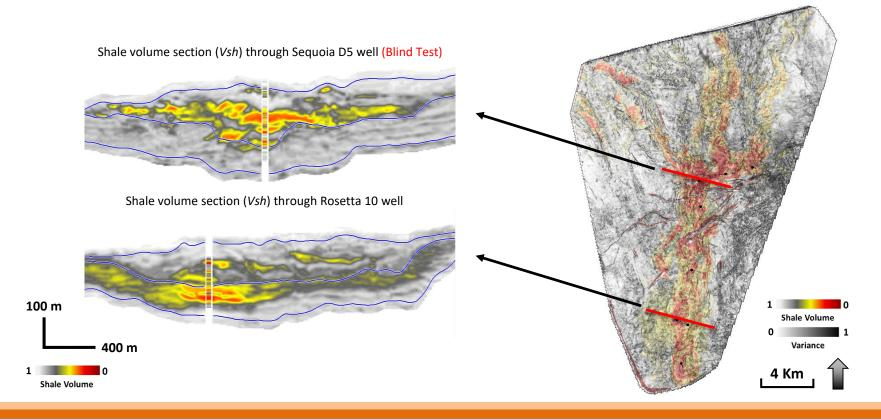
### **PNN Results – Water Saturation**



### PNN Results – Porosity



### PNN Results – Shale Volume



### Contents

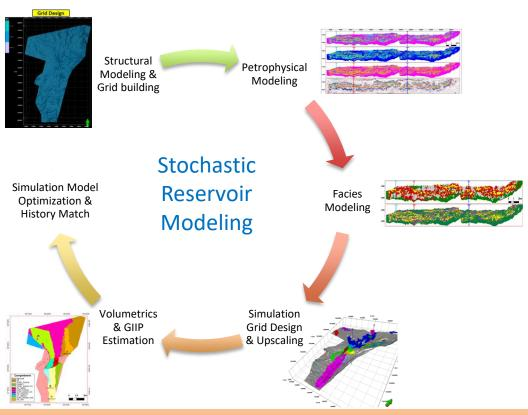
Introduction

#### Methodology

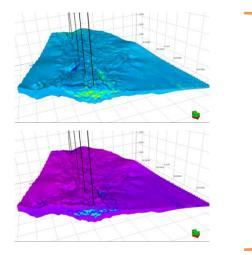
- Data Conditioning
- Probabilistic Neural Network
- Static Modeling
- Dynamic Testing
- Conclusion

### Stochastic Reservoir Modeling Workflow

- Stochastic reservoir modeling
  - Consider the spatial statistics and uncertainties.
  - Require months from initial model concept to flow simulation.
  - Early stages errors become cumulative and are difficult to retrospectively change.

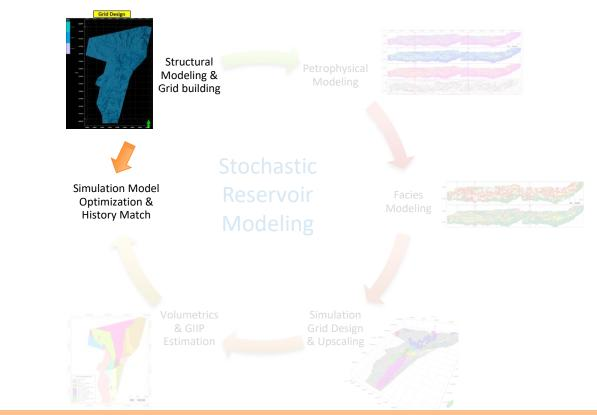


### The Proposed Workflow



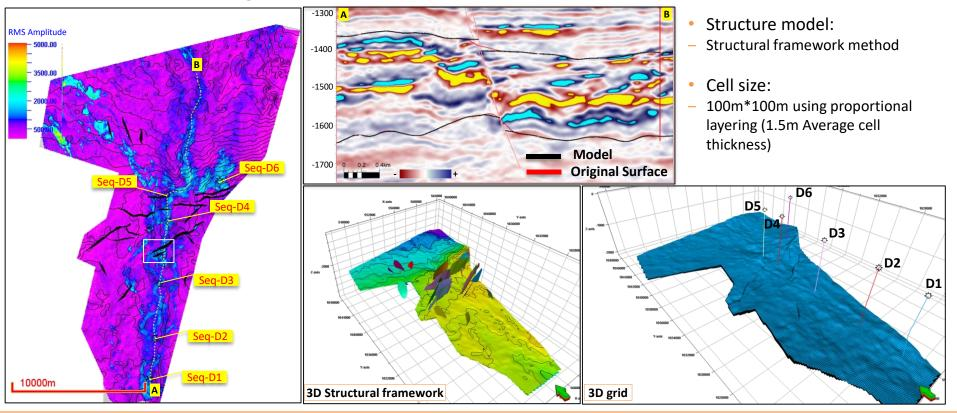
Water Saturation and Porosity from PNN

- Decreases the statistical uncertainty.
- Reduces the reservoir modeling construction time by 80%.
- Mitigates the cumulative error problems.

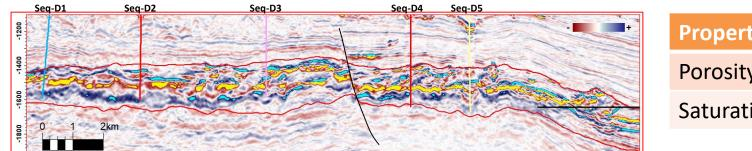


#### 13th Middle East Geosciences Conference and Exhibition

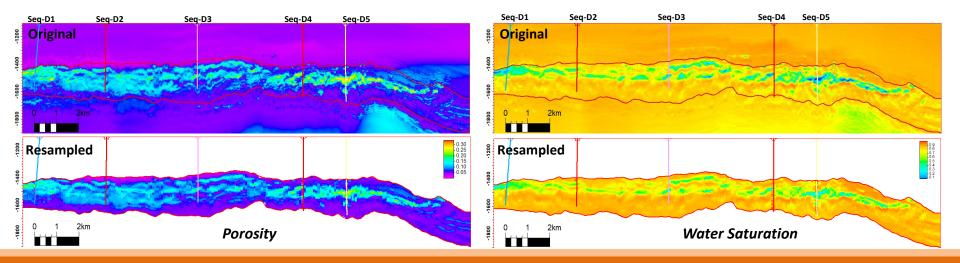
#### **Static Modeling**



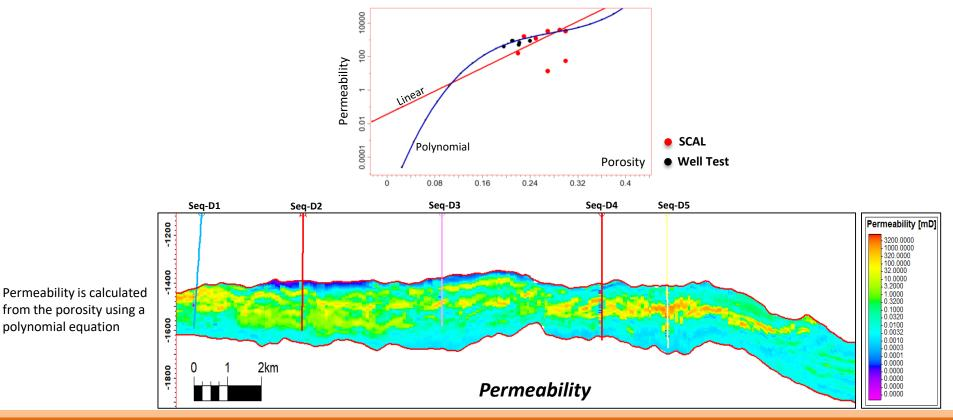
### Porosity and Water Saturation Resampling



Property	resampling
Porosity	Arithmetic
Saturation	Arithmetic



#### Porosity-Permeability Relationship



### Contents

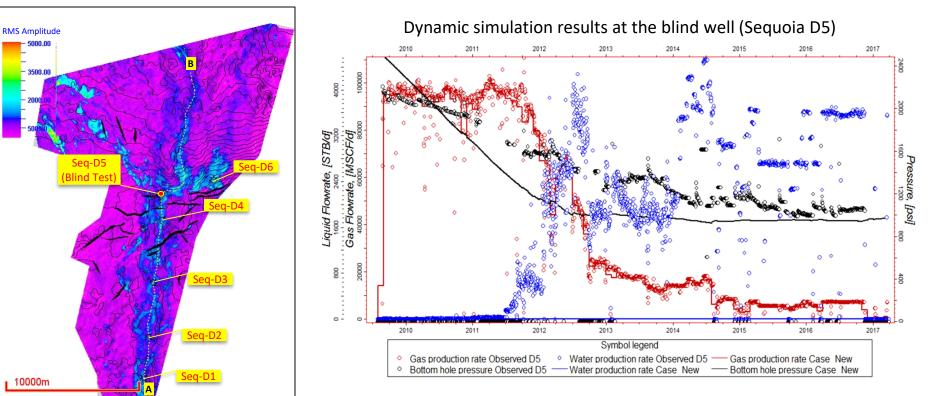
Introduction

#### Methodology

- Data Conditioning
- Probabilistic Neural Network
- Static Modeling
- Dynamic Testing
- Conclusion

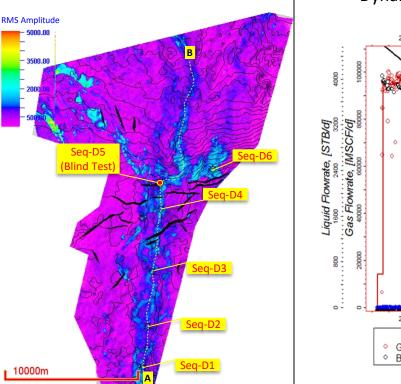
#### 13th Middle East Geosciences Conference and Exhibition

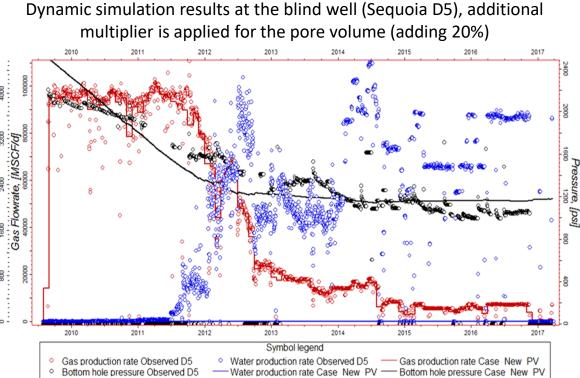
#### **Dynamic Testing**



#### 13th Middle East Geosciences Conference and Exhibition







### Contents

- Introduction
- Methodology
  - Data Conditioning
  - Probabilistic Neural Network
  - Static Modeling
  - Dynamic Testing
- Conclusion

### Conclusion

- Probabilistic neural network predicts shale volume, porosity, and water saturation
  3-D volumes
  - Fast training process
  - Results show high accuracy
- Integrating the PNN in the static modelling
  - Decreases the statistical uncertainty and mitigates the cumulative error problems
  - Reduces the reservoir modeling time by about 80%
- Some details may be lost during the resampling process
  - Finer grid is required or multi-segment model
  - Apply multipliers



### Acknowledgement

Rashid Petroleum Company (RASHPETCO) and Egyptian General Petroleum Corporation (EGPC) are acknowledged for granting permission to publish this work



### **THANKS**





13<sup>th</sup> Middle East Geosciences Conference and Exhibition **CONFERENCE:** 

5 – 8 March 2018

**EXHIBITION:** 

6 – 8 March 2018

**BAHRAIN INTERNATIONAL EXHIBITION & CONVENTION CENTRE** 

### References

**Cross, I., Cunningham, A., Cook, R., Taha, A., Esmaiel, E., and Swidan, N., 2009,** 3-D Seismic Geomorphology of a Deepwater Slope Channel System: The Sequoia Field, Offshore West Nile Delta, Egypt: AAPG Convention, Denver, Colorado.

**Mohamed, I., Shenkar, O., and Mahmoud, H., 2017,** Understanding reservoir heterogeneity through water saturation prediction via neural network — A case study from offshore Nile Delta: *The Leading Edge*, 36, 298-3.

**Mohamed, I., El-Mowafy, H., Kamel, D., and Heikal, M., 2014,** Prestack seismic inversion versus neuralnetwork analysis: A case study in the Scarab field offshore Nile Delta, Egypt: *The Leading Edge*, 33(5), 498–500, 502, 504, 506.

Samuel, A., B. Kneller, S. Raslan, A. Sharp, and C. Parsons, 2003, Prolithic deep-marine slope channels of the Nile Delta, Egypt: AAPG Bulletin, v. 87, p. 541–560.